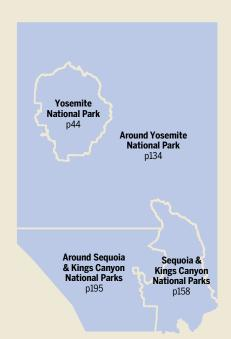


Yosemite, Sequoia & Kings Canyon


NATIONAL PARKS




Beth Kohn. Sara Benson

PLAN YOUR TRIP

Sequoia & Kings Canyon 4
Yosemite, Sequoia & Kings Canyon Map 6
Yosemite, Sequoia & Kings Canyon Top 16 8
Need to Know16
What's New18
If You Like19
Month by Month 22
Itineraries 24
Activities 28
Travel with Children 36
Travel with Pets41





ON THE ROAD

YOSEMITE NATIONAL	Sights 97
PARK44	Yosemite Valley97
Day Hikes	Glacier Point & Badger Pass 105
Yosemite Valley52	Wawona
Glacier Point & Badger Pass 56	Big Oak Flat Road &
Wawona 59	Tioga Road
Big Oak Flat Road &	Tuolumne Meadows 113 Hetch Hetchy 116
Tioga Road	Sleeping117
Tuolumne Meadows65 Hetch Hetchy70	Eating & Drinking 126
Overnight Hikes 72	Lucing & Dinking 120
	AROUND YOSEMITE
Yosemite Valley	NATIONAL PARK 134
Badger Pass	West of Yosemite 136
Big Oak Flat Road &	Highway 140 136
Tioga Road76	Highway 120 (West) 138
Tuolumne Meadows79	South of Vocamita
Hetch Hetchy85	(Highway 41)140
Driving	Oakhurst140
Cycling	Fish Camp
Other Activities90	Eastern Sierra 142
Rock Climbing & Bouldering90	Tioga Pass & Around 142
Horseback Riding91	Bridgeport 143
Rafting & Kayaking 92	Bodie State Historic Park144
Swimming92	Virginia Lakes 144
Fishing93	Lundy Lake
Hang Gliding 94	Lee Vining
Boating94	Mono Lake
Golf94	June Lake Loop 147
Campfire & Public	Mammoth Lakes148
Programs94	Around Mammoth
Winter Activities 95	Lakes
Cross-Country Skiing 95	Bishop
Downhill Skiing & Snowboarding96	Ancient Bristlecone Pine Forest154
Snowshoeing97	Independence155
Ice-Skating97	Manzanar National
Snow Camping 97	Historic Site 155
Sledding & Tubing 97	Lone Pine
	Mt Whitney 157

Contents

SEQUOIA & KINGS CANYON NATIONAL PARKS 158
Day Hikes 162
Sequoia National Park 162
Kings Canyon National Park 166
Overnight Hikes 169
Sequoia National Park 169
Kings Canyon National Park 169
Driving 173
Other Activities175
Caving 175
Swimming, Canoeing, Kayaking & Boating 176


Horseback Riding &
Pack Trips
Rock Climbing176
Fishing 176
Snow Sports 176
Sights 178
Sequoia National Park 178
Kings Canyon National Park 182
Sleeping 185
Eating & Drinking 192
AROUND SEQUOIA
& KINGS CANYON
NATIONAL PARKS195
Visalia196
Thurs D'

UNDERSTAND

The Parks Today	200
listory	202
Geology	208
Vildlife	.213
Conservation	220

SURVIVAL GUIDE

Clothing & Equipment	224
Directory A–Z	228
Transportation	236
Health & Safety	.241
ndex	247
Map Legend	255



SPECIAL FEATURES

Activities	. 28
Travel with Children	. 36
Travel with Pets	41
Wildlife	213
Clothing & Equipment	224

Itineraries



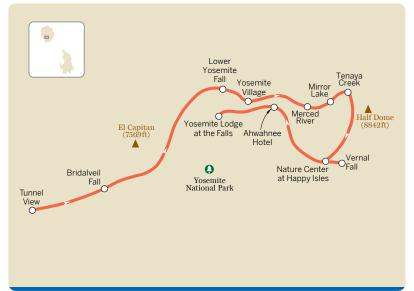


Grand Tour - Sequoia to Alabama Hills

Hikes, hot springs and spectacular geology show off the best of the Eastern Sierra and the national parks.

Kick off the trip with three to four days in the **Sequoia** and **Kings Canyon National Parks**, touring the ancient trees, ethereal caves and show-stopping river canyon. Heading north, camp at **Wawona** and budget a day for the southern reaches of **Yosemite National Park**. Spend *at least* three days exploring the miraculous falls and granite monoliths of **Yosemite Valley**, then hike the trails of Yosemite's high country while camped at **Tuolumne Meadows**.

East of the park, take a full day to explore the surreal countryside around **Saddlebag Lake**, then journey over to **Mono Lake**. Detour north to the ghost-town ruins of **Bodie State Historic Park**, and then south for the mountain vistas buffering the **June Lake Loop**. From **Mammoth Lakes**, hike to the bizarre formation of the **Devils Postpile National Monument** before heading to **hot springs** at sunset. Next, wind up the road to the **Ancient Bristlecone Pine Forest** to breathe the thin air and marvel at the gnarled time-capsule trees. On your final day tour the solemn remains of **Manzanar**, and catch a film-worthy sunset at the Alabama Hills in **Lone Pine**.



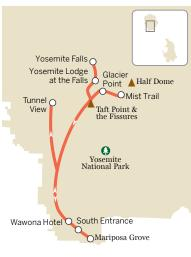


If you really, really only have one day to see Yosemite, this whirlwind tour ticks off all the must-sees.

On your way in, stop at **Tunnel View** to drink in views of the entire Valley, with the iconic Half Dome front and center and Bridalveil Fall plunging in the distance. Drive over to see heavenly **Bridalveil Fall** up close; put on some flip-flops or galoshes and pack rain gear if it's spring, because the spray turns the sidewalk into a flowing creek. Aim your camera at its misty rainbows and yell over the thundering water. Afterward, pull over just east along Southside Dr and try to spot the microscopic-sized climbers working their way up the sheer granite of El Capitan. Keep your eyes peeled for wildlife wandering about the meadows, and then park in one of the Valley's day-use parking lots. Rent a bicycle from Yosemite Lodge or Curry Village and ride to the viewing area at the base of **Lower Yosemite Fall**. Follow the bike path to **Yosemite Village**, and hitch up at Degnan's Deli for a lunch of fresh sandwiches and soup.

Saunter over to the Yosemite Valley Visitor Center, explore the center's exhibits of park geology and wildlife, and peruse the Yosemite Conservancy Bookstore. Saddle up again and ride east on the dedicated bike path, crossing the **Merced River** and eluding four-wheeled traffic. Continue on to **Mirror Lake** and snap a photo of Half Dome's dignified reflection in its shallow waters, and stroll along **Tenaya Creek** to find quiet nooks to sit along its shore. Pedal south to **Nature Center at Happy Isles** to hear what sounds the park animals make, and consider a longer hike up the short but steep trail to **Vernal Fall**. If you don't have time for the 2.4-mile round-trip, you could stop at the footbridge below the fall. Zip over to the historic **Ahwahnee Hotel** for a well-deserved cocktail or coffee, and then return the bike before indulging in the excellent food and views at the Mountain Room Restaurant at **Yosemite Lodge at the Falls**.







Yosemite Complete



Pack in all of Yosemite's major sights on a greatest hits tour of waterfalls, sequoias and high-country vistas.

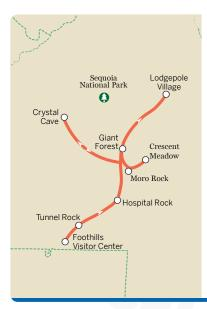
Spend your first day strolling the crowdfree **Yosemite Valley** loop trails. Next day, experience mind-altering views hiking the drenched **Mist Trail** to **Vernal and Nevada Falls**. Be a lazy toad the following day, floating the **Merced River** – the best rafting views you'll ever have. Reserve day four to huff and puff the Four Mile Trail to **Glacier Point**, the park's most famous viewpoint, or take a climbing class with the Yosemite Mountaineering School.

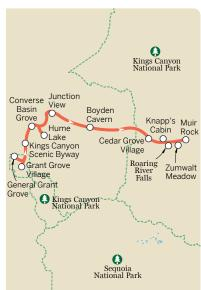
Drive out to Hetch Hetchy for a day trip and hike to **Tueeulala and Wapama Falls**. Next morning gobble down breakfast at the historic **Wawona Hotel**, park at the **South Entrance**, and explore the ancient **Mariposa Grove**. Pack a lunch and hike to thundering **Chilnualna Falls**, near Wawona. The following day marvel at **Olmsted Point** from the Tioga Rd viewpoint, and take in the dazzling views from the sandy shores of **Tenaya Lake**. Wind up your trip with a wander around the Sierra Nevada's biggest alpine meadow while camped at **Tuolumne Meadows**.

Feast on a multi-course banquet of Valley attractions, scenic overlooks and giant sequoias.

On Saturday, pack a lunch and head out pronto to conquer the long upward climb of either the **Mist Trail** or the **Yosemite Falls** trail, giving yourself oodles of time and lots of scenic breather stops along the way. Quench your thirst post-hike with a celebratory drink at the festive Mountain Room Bar in **Yosemite Lodge at the Falls**, and in the evening, hear the rangers spin tales around the flames at a convivial Campfire Program.

On your final day, pack up and proceed to **Glacier Point**, stopping en route for a leisurely stroll to vertigo-inducing **Taft Point and the Fissures**. Save lunch for when you get to road's end, in full view of Half Dome and Vernal and Nevada Falls. Continue past Wawona to the **South Entrance**, ditching the car for the shuttle to take a gander at the giant sequoias of **Mariposa Grove**. Return to the historic **Wawona Hotel** for a dinner in its classy dining room. On your way home, catch the remains of the day at the magnificent **Tunnel View** lookout, taking in one last Valley eyeful before leaving.





Sequoia National Park

Big trees, deep caves and high granite domes are all on the agenda for this daylong tour of Sequoia National Park's biggest highlights.

Start your day at the **Foothills Visitor Center** to get oriented and grab lateafternoon tour tickets for Crystal Cave. Head north on the Generals Hwy, stopping at **Tunnel Rock** – visualize squeezing through in a Tin Lizzie – and to see Native American pictographs and grinding holes at **Hospital Rock**, near riverside swimming holes.

Arriving in **Giant Forest**, let yourself be dwarfed by the majestic General Sherman Tree, the world's largest. Learn more about giant sequoias at the kid-friendly Giant Forest Museum. Snap a photo of your car driving through the Tunnel Log, or hop on the park shuttle for a wildflower walk around **Crescent Meadow** and to climb the puff-and-pant stairway up **Moro Rock** for bird's-eye canyon and peak views.

Picnic by the river at **Lodgepole Vil- lage**, then visit the chilly underground wonderland of **Crystal Cave**, where you can marvel at delicate marble formations while easing through eerie passageways.

Kings Canyon National Park

From giant sequoia crowns to the depths of the Kings River canyon, this twisting scenic drive is an eye-popping revelation.

Start in **Grant Grove Village** at the northern end of the Generals Hwy. Take a walk in **General Grant Grove**, encompassing the world's third-largest living tree and the gigantic Fallen Monarch. Drive down the **Kings Canvon Scenic Byway** (Hwy 180). It passes through the Giant Sequoia National Monument, where you can bump over a dirt road to Converse **Basin Grove** and hike to the lonely Boole Tree. Cool down with a dip at **Hume** Lake. Back on the scenic byway, which starts descending precipitously, pull over to survey the canyon depths and distant peaks from lofty Junction View and take a tour of **Boyden Cavern**.

Cruise past **Cedar Grove Village**. Feel waves of spray from roadside **Roaring River Falls** and admire striking canyon views in verdant **Zumwalt Meadow**, a bird-watching spot with a boardwalk nature trail. At truthfully named Roads End, cool off at the beach by **Muir Rock** before turning around and driving back to catch a canyon sunset from historic **Knapp's Cabin**.

Map Legend

Sights

- Beach
- Bird Sanctuary
- Buddhist
- Castle/Palace Christian
- Confucian
- Mindu
- Islamic
- Jain
- lewish
- Monument
- Museum/Gallery/Historic Building
- Shinto Sikh
- Taoist
- Winery/Vineyard
- Zoo/Wildlife Sanctuary
- Other Sight

Activities. Courses & Tours Bodysurfing

- Diving
- Canoeing/Kayaking
- Course/Tour
- Sento Hot Baths/Onsen
- Skiing
- Snorkeling Surfing
- Swimming/Pool
- Walking
- Windsurfing Other Activity

Sleeping Sleeping

- Camping
- Eating

Eating

Drinking & Nightlife

- Drinking & Nightlife Cafe

Entertainment

Entertainment

Shopping

Shopping

Information

- Bank
- Embassy/Consulate ♠ Hospital/Medical
- @ Internet
- Police
- Post Office Telephone
- (1) Toilet
- Tourist Information
- Other Information

Geographic Beach

- Gate
- Hut/Shelter
- Lighthouse
- Lookout
- Mountain/Volcano
- Oasis
- Park
-) (Pass Picnic Area
- Waterfall

Population

- Capital (National) Capital (State/Province)
- City/Large Town
- Town/Village

Transport

- Airport
- BART station
- Border crossing
- Boston T station
- Bus
- ++ € ++ Cable car/Funicular
- 🚳 Cycling
- Ferry
- Metro/Muni station
- Monorail
- Parking
- Petrol station
- Subway/SkyTrain station
- Taxi
- +-- Train station/Railway
- -- Tram
 - Underground station
 - Other Transport

Note: Not all symbols displayed above appear on the maps in this book

Routes

Tollway Freeway

> Primary Secondary

Tertiary

Unsealed road

Road under construction

Plaza/Mall

Steps Tunnel

Pedestrian overpass

Walking Tour Walking Tour detour

Path/Walking Trail

Boundaries -- International

State/Province

Disputed

Regional/Suburb Marine Park

Cliff - Wall

Hydrography

River, Creek Intermittent River Canal

Water

Dry/Salt/Intermittent Lake

Reef

Areas

Airport/Runway Beach/Desert

Cemetery (Christian)

Cemetery (Other)

Glacier

Mudflat

Park/Forest

Sight (Building)

Sportsground

Swamp/Mangrove

©Lonely Planet Publications Pty Ltd



OUR STORY

A beat-up old car, a few dollars in the pocket and a sense of adventure. In1972 that's all Tony and Maureen Wheeler needed for the trip of a lifetime – across Europe and Asia overland to Australia. It took several months, and at the end – broke but inspired – they sat at their kitchen table writing and stapling together their first travel guide, *Across Asia on the Cheap*. Within a week they'd sold 1500 copies. Lonely Planet was born. Today, Lonely Planet has offices in Franklin, London,

Melbourne, Oakland, Beijing and Delhi, with more than 600 staff and writers. We share Tony's belief that 'a great guidebook should do three things: inform, educate and amuse'.

OUR WRITERS



Beth Kohn

Yosemite National Park, Around Yosemite National Park A lucky long-time resident of San Francisco, Beth lives to play outside or splash in big puddles of water. For this guide, she navigated late season snow on Yosemite's North Rim, tipped her hat to a trailside yearling near North Dome and saw the biggest shooting star of her life while camping in Tuolumne Meadows. When not busy at her laptop, she crosses off sections of the Pacific Crest Trail and explores the

never-ending playground of the Eastern Sierra. An author of Lonely Planet's California and Mexico guides, you can see more of her work at www.bethkohn.com. Beth also wrote the Welcome to Yosemite, Sequoia & Kings Canyon's Top 16; Need to Know; What's New; If You Like; Month by Month; The Parks Today; Transportation and Directory A-Z chapters.

Read more about Beth at: http://auth.lonelyplanet.com/profiles/bethkohn



Sara Benson

Sequoia & Kings Canyon National Parks, Around Sequoia & Kings Canyon National Parks After graduating from college, Sara jumped on a plane to California with just one suitcase and \$100 in her pocket. She has worked seasonally for the National Park Service as a wilderness trailhead ranger in Kings Canyon National Park. For this book, she hiked across tricky talus slopes nearly 10,000ft in elevation during a rainstorm, and sidestepped black bears and wildfires. The

author of more than 65 travel and nonfiction books, Sara is the lead writer for Lonely Planet's California guide. Follow her latest adventures online at www.indietraveler.blogspot.com, www. indietraveler.net, @indie_traveler on Twitter and indietraveler on Instagram. Sara also wrote the Yosemite, Sequoia & Kings Canyon's Top 16; Activities; Travel with Children; Travel with Pets; History; Geology; Wildlife; Conservation; Clothing & Equipment; and Health & Safety chapters.

Read more about Sara at: http://auth.lonelyplanet.com/profiles/Sara Benson

Published by Lonely Planet Publications Pty Ltd

ABN 36 005 607 983 4th edition – April 2016 ISBN 978 1 74220 744 5

© Lonely Planet 2016 Photographs © as indicated 2016

10 9 8 7 6 5 4 3 2 1

Printed in China

All rights reserved. No part of this publication may be copied, stored in a retrieval system, or transmitted in any form by any means, electronic, mechanical, recording or otherwise, except brief extracts for the purpose of review, and no part of this publication may be sold or hired, without the written permission of the publisher. Lonely Planet and the Lonely Planet logo are trademarks of Lonely Planet and are registered in the US Patent and Trademark Office and in other countries. Lonely Planet does not allow its name or logo to be appropriated by commercial establishments, such as retailers, restaurants or hotels. Please let us know of any misuses: lonelylplanet.com/ip.

Although the authors and Lonely Planet have taken all reasonable care in preparing this book, we make no warranty about the accuracy or completeness of its content and, to the maximum extent permitted, disclaim all liability arising from its use.



© Lonely Planet Publications Pty Ltd. To make it easier for you to use, access to this chapter is not digitally restricted. In return, we think it's fair to ask you to use it for personal, non-commercial purposes only. In other words, please don't upload this chapter to a peer-to-peer site, mass email it to everyone you know, or resell it. See the terms and conditions on our site for a longer way of saying the above - 'Do the right thing with our content.'